

Mississippi Water Resources Conference - Jackson, Mississippi April 3, 2012



Presentation Outline

- Deer Island Background
 - Location and History
 - Habitat and Structure
- Beneficial Use (BU)
 - History of BU Program & Law
 - State of Mississippi BU Master Plan
- Deer Island Marsh Restoration Project
 - Mississippi Department of Marine Resources (DMR)
 - U.S. Army Corps of Engineers (Corps)
 - Port of Gulfport (Port)
- Future of BU at Deer Island and in Mississippi



Location and History

- Harrison & Jackson County off the coast of Biloxi
- Remnant of nearshore area
- Native American population
- Europeans arrive early 1700s
- Farming and fishing communities established
- Last residents left in 1969 following Hurricane Camille
- Purchased by the State in 2003 as part of the Coastal and Estuarine Land Conservation Program





Habitat and Structure

- Variety of habitats from sandy beaches to marshy interior
- Vast expanses of pine trees inhabited the island
- Habitat severely damaged by tropical storms
- Tree loss and lack of fires encouraged brush and shrubs to spread
- Decaying root structure provides an erosion pathway







Habitat and Structure

- Land loss estimated at 2 acres per year
- Island has decreased approximately 30% to 50% since the mid-1800s
- Eastern portion,
 "Little Deer," is not visible at low tide





History of BU Program

- 2001 Corps & DMR identify potential BU sites
- 2002 DMR develops the Long-Term Comprehensive Master Plan for Beneficial Uses of Dredged Material along Coastal Mississippi
 - Deer Island identified as a pilot project for future BU sites
- 2008 Beneficial Users Group (BUG) formed
 - State and federal agencies, co-facilitated by DMR and the Corps, Mobile District
 - Private stakeholders (e.g., local ports)
- 2010 BUG recommends revised legislation
 - House Bill 1440 passed March 2010
 - Coastal Wetlands Protection Act § 49-27-61, effective July 1, 2010



2010 BU Law



- Requires BU for materials dredged from wetland areas of Mississippi
- Applicable if over 2,500 cubic yards (cy) are removed for a project
- Exemptions
 - Projects conducted by an exempt governmental agency
 - Projects conducted under governmental grant or bond proceeds
 - Projects that remove 2,500 cy or less from a permitted wetland area



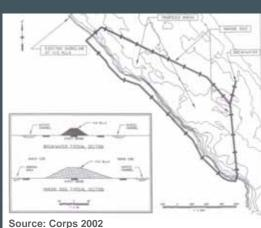
2011 BU Master Plan Update

- Guided by the DMR and BUG
- Mississippi Coastal Improvements Program (MsCIP) study quantified sediment transport rates in the Mississippi Sound
- Provides potential BU sites and concepts
- Outlines permitting regulations (state and federal)
- Provides sediment testing protocols
 - Based on Corps and USEPA guidance
 - Simplified analytical, toxicity, and chemical testing
 - 10-day bioassay tests
 - Basic chemistry for metals, pesticides, and other COC's
- BUG initiates permitting actions for BU sites across the coast



Deer Island Marsh Creation Project DMR and Corps, 2002

- Eastern tip of Deer Island experiences high erosion rates
- Authorized under Section 204 of the Water Resources Development Act of 1992
- Concept designs Spring 2001
- Design completed Fall 2002
- Dike and coastal protection completed Spring 2003
- Marsh fill added Fall 2003




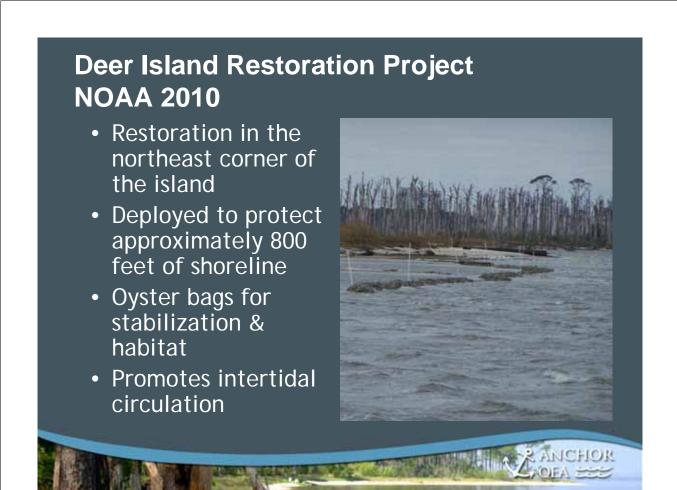


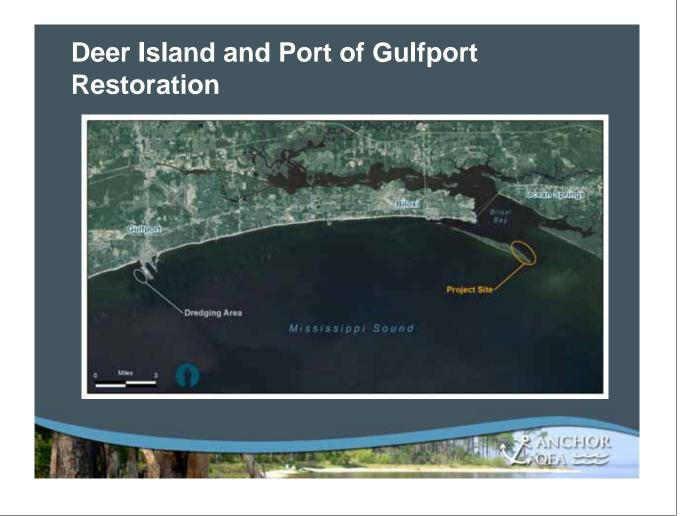












Deer Island BU & Port of Gulfport 2012

- Design & permit assistance by Anchor QEA
- Approximately 350,000 cy of soft foundation material
- Materials tested using interim quality protocols
 - 4 composite samples collected
 - Bioassay results show no significant mortality
- Geotechnical Investigation at the Port & BU Site
 - 26 jet probes to interlace existing borings at Deer Island
 - 16 borings at the Port to quantify poor structural foundation materials and volumes



Sediment Test Locations Port of Gulfport





Geotechnical Testing Locations Deer Island





- Designed with DMR, Port, & Stakeholders
- Corps rebuilt existing cell under MsCIP
- Refill existing BU cell and construct additional expansion area BU cell
 - Open at the western end to encourage circulation and habitat development
 - Can be expanded for additional material
 - Mimics the historic 1850s footprint
 - Intertidal plant species
 - Chenier for nesting





Deer Island Beneficial Use Port of Gulfport 2012

- Pump dredged material into the BU cells
- Construct mounds at various locations in the cell interior
- Placement method creates habitat diversity across the site
- Planned construction for this site is set for mid- to late-2012





- Restore 1850s footprint
 - Re-establish "Little Deer" to the east
 - Create > 7,500 feet of shoreline
 - 1.1 million cy in place needed for restoration
- Enhance habitats
- Dampen effects of coastal storms





Future of Mississippi BU Program



- Project Management Plan
 - Supplements the 2011 Master Plan
 - Adaptive management
 - Identifies sites and concepts for restoration
 - Provides SOP & streamlined process
- Re-developing marsh and nearshore habitats
- Keep Mississippi sediments in the system
- Guidelines to enhance and protect our coastal resources into the future

